















### Soil biodiversity monitoring in France

A. Bispo, C. Imbert and C. Jolivet, INRAE A. Leveque and N. Bougon, OFB

on the behalf of GIS Sol







# GIS Sol a Scientific Interest Group on soils dedicated to collect, use and give access to soil data in France

#### **Involvement:**

- 2 ministries (Agriculture and Environment),
- 2 national agencies (Environment and Biodiversity)
- 4 research institutes (INRAE, IRD, IGN and BRGM)
- INRAE InfoSol: coordination of programs and databases

### Main aims:

- Survey and monitor French soils
- Organize and store soil samples and soil information
- Give access to soil information and samples
- Support public policies











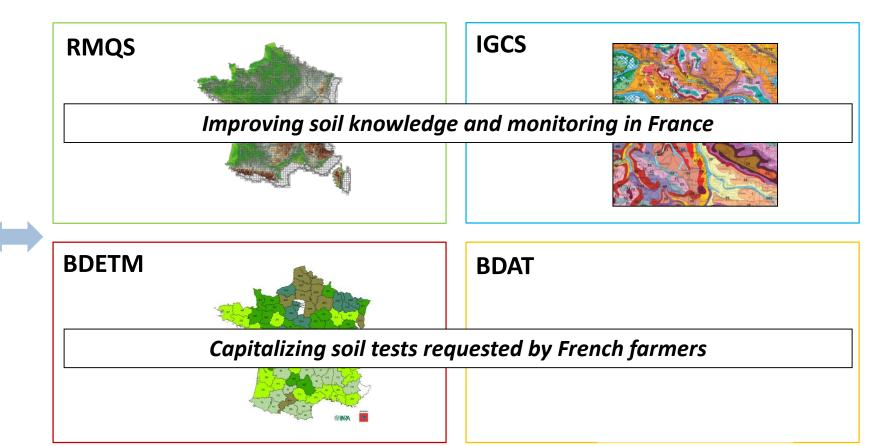








# Four main soil survey and monitoring programmes



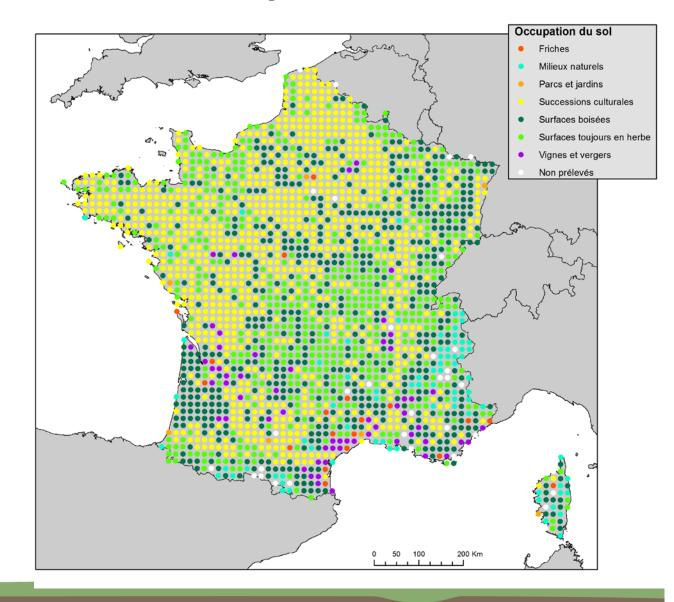
**BDSoIU** 

On going (urban soil data)



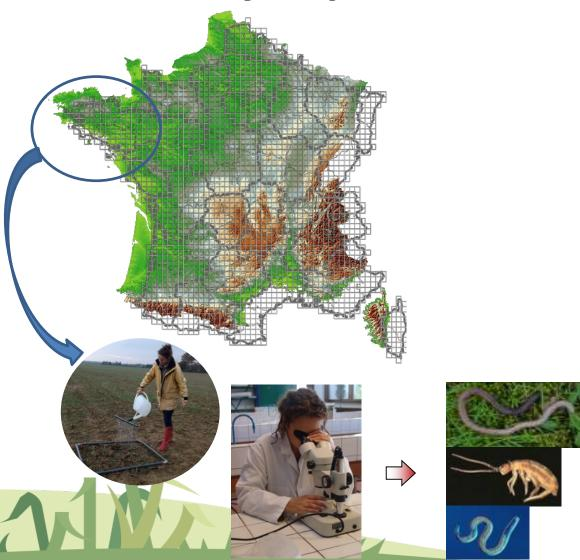
# **RMQS: French National Soil Quality Network**

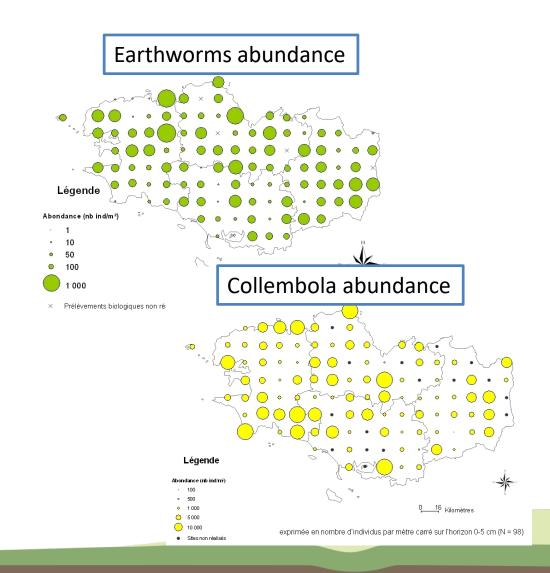
- 2240 sites, 16 km x16 km grid
- On different land uses in continental France and overseas territories
- Each site is sampled every 15 years, since 2000 (2nd campaign started in 2016)
- 12 sub-contracted teams in France doing the fieldwork, based on a common manual
- Data available on soil:
  - Physical and chemical characteristics,
  - Contaminants,
  - Biodiversity,
  - Management practices



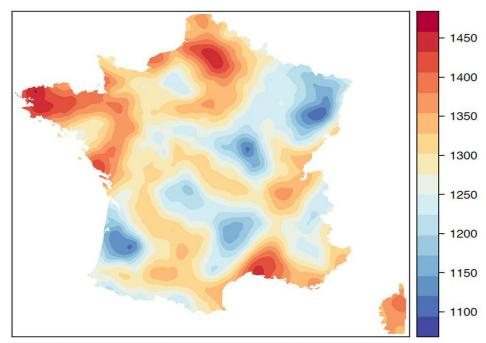


# Early experiences – Soil fauna (2005-2010)






# Early experiences - Microbial biomass and bacterial communities (based on DNA extracts) (2005-...)



Source: © GIS Sol, UMR Agroécologie - équipe BIOCOM, plateforme GenoSol



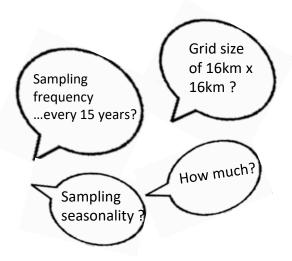
### Currently testing the inclusion of soil biodiversity in the RMQS

- OFB is in charge of a French long-term biodiversity monitoring network?
  - Based on these early experiences, in 2018, OFB approached the GIS Sol about the possible inclusion of soil biodiversity in this national network
  - RMQS being the possible device for such measurements (as already implemented in mainland France and overseas territories)





- Our strategy
  - Ask experts (on the indicators, the sampling strategy, the sampling procedures, the logistical constrains, the costs...)
  - Develop a handbook to be tested, identify relevant labs and estimate costs
  - Test the handbook on field with all partners across France
  - Analyze the results and feedbacks from field operators and labs
  - Conclude...





# 5 protocols selected to monitor both taxa and functions

Surface soil \* Already done in the RMQS composite sample\*

Bacteria, Fungi and Protists Nematods Soil seed bank Enzymatic activity Organic matter degradation

Cylindrical split corer ø 5 cm

Below-ground mesofauna

Cylindrical split corer ø 16 cm

Soil porosity









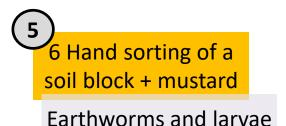




## 5 protocols selected to monitor both taxa and functions

6 Pitfall traps

Surface macro and mesofauna



















First lessons from the field







Mean duration for applying on field the 5 protocols: 8h (min ~6h and max ~11h ) with 2 (or 3) people in addition to the team already involved for classical monitoring



Gis Sol





EU Soil Observatory, Stakeholder Forum Soil biodiversity Session

# Next steps and conclusion

#### Next steps:

- Finish the field testing (February 2022)
- Update the manual, manage and analyze the data (spring) 2022)
- Conclude and decide with OFB about what to monitor and how

#### 1st conclusions

- Sampling soil biodiversity is feasible on an existing network (as demonstrated by early experiments)
- Requires time (and money)
- Will we need to adapt the overall monitoring process?



